BYOD in the Geography Classroom

Rebecca Nicholas, Contour Education



Introduction



My experience....

What does BYOD look like in the classroom?

QR Codes



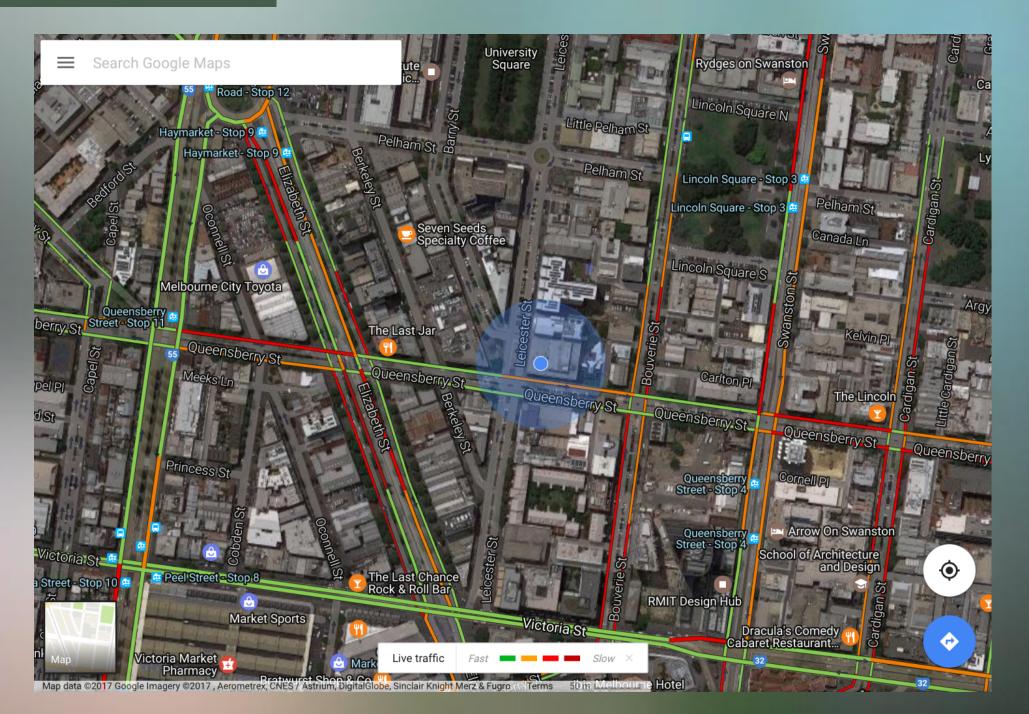
Data Collection

If you want to collect any type of data, there will be an app.....

Feature to be investigated	Арр	Equivalent field kit
Location	Google Earth, compass	Paper map, GPS
Distance	Google map	Tape measure, paper map
Landscape photos	Photosynth	Digital camera
Recording plants	Built-in camera	Digital camera
Species identification	LeafSnap*, iSpot*	Field guide books
Note taking, lecture recording	Notes, inbuilt camera/video recorder	Clip-board and pencil, digital camera
Annotating photo, sketching features	Jotter	Clip-board and pencil
Topography, slope	Altimeter, theodolite	Ebney level
Time	Clock	Stopwatch
Calculation, data analysis	CalcMadeEasy	Scientific calculator
Weather	BBC weather	Local paper, hotel chart
Sharing information	Dropbox, email	Photocopying data sheets

Article - Mobile Devices and their Usefulness to Fieldwork

Data Collection



BYOD in the Field - Some Examples





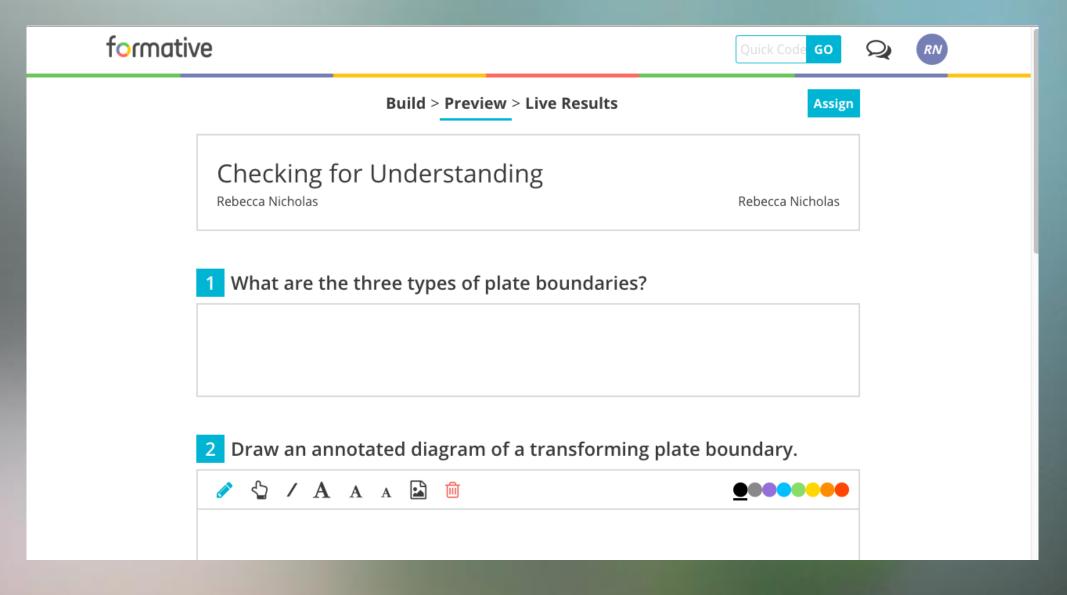
Google play

teachers collect real-time formative

student devices

assessment data without the need for

Go Formative



Plickers



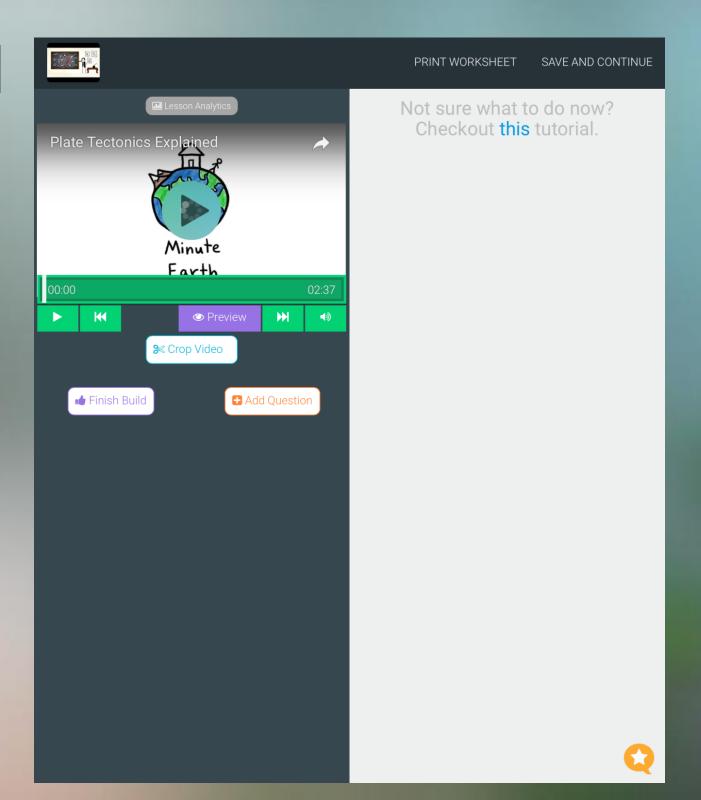
Google play

? Help

collect real-time formative assessment data without the

need for student devices

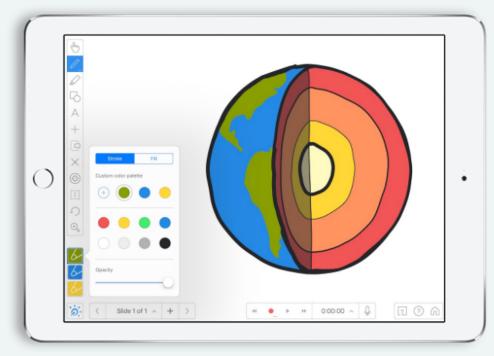
Playposit



Explain Everything

Features

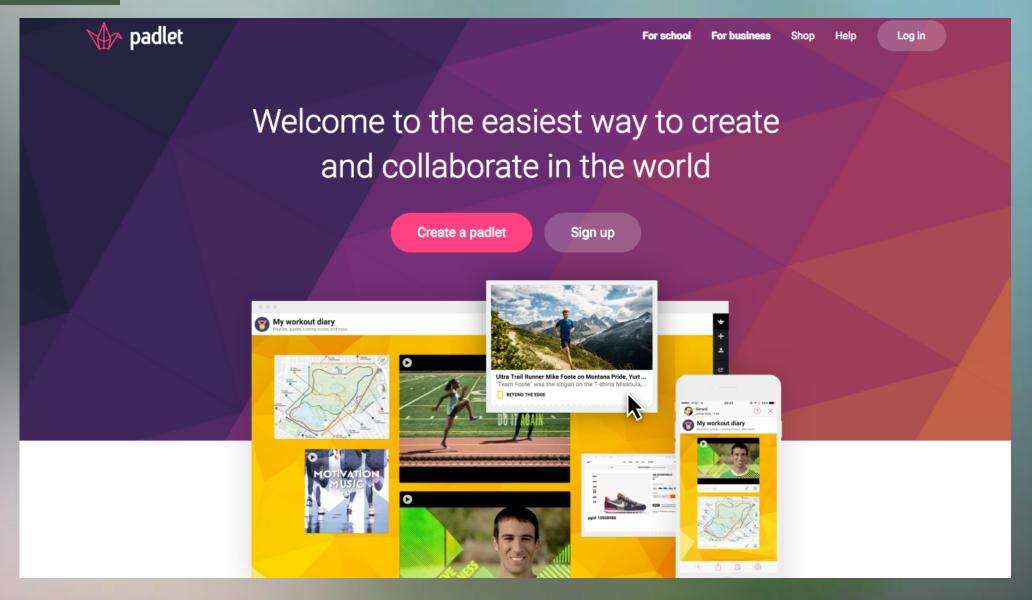




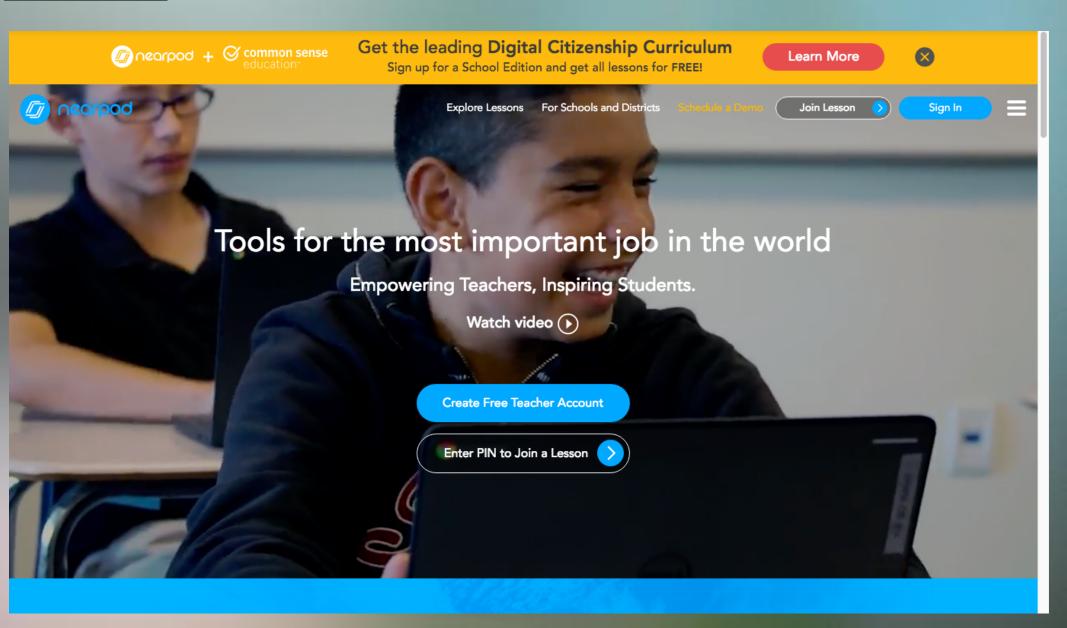


Learn more

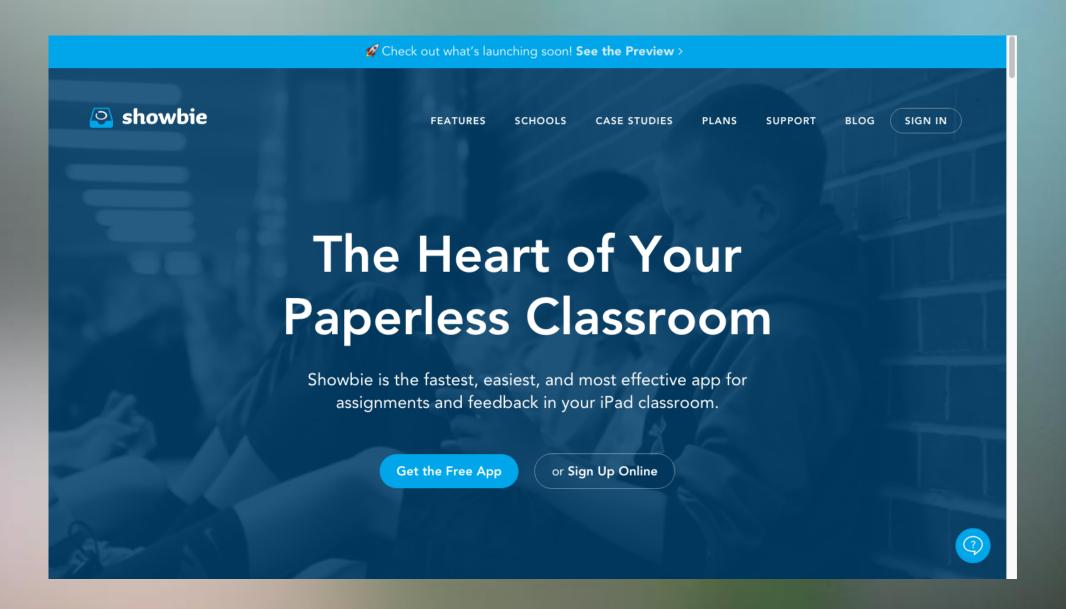
Padlet



Nearpod



Showbie



Viewranger









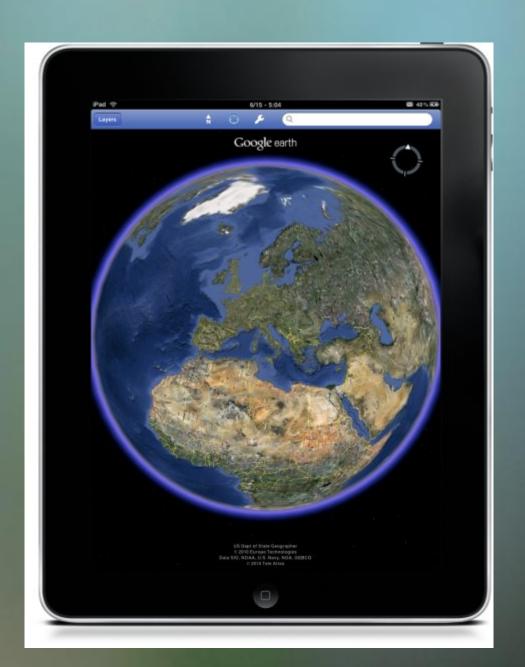




Skitch

Mapping





Questions?